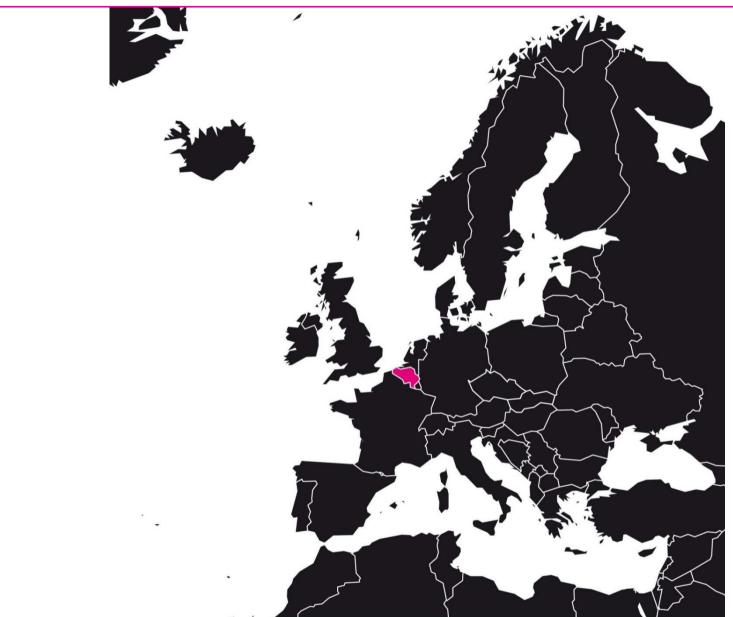


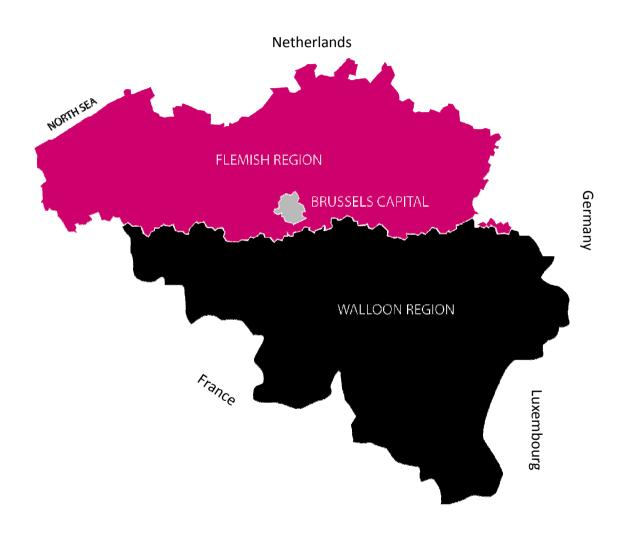


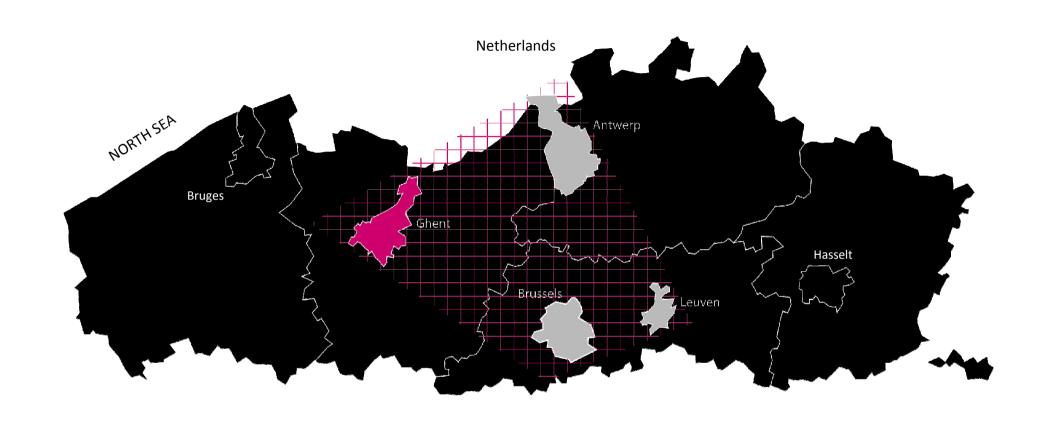


- geographic location
- desired spatial structure
- strategic core projects
- monitoring system
- consultation
- interim results
- conclusions



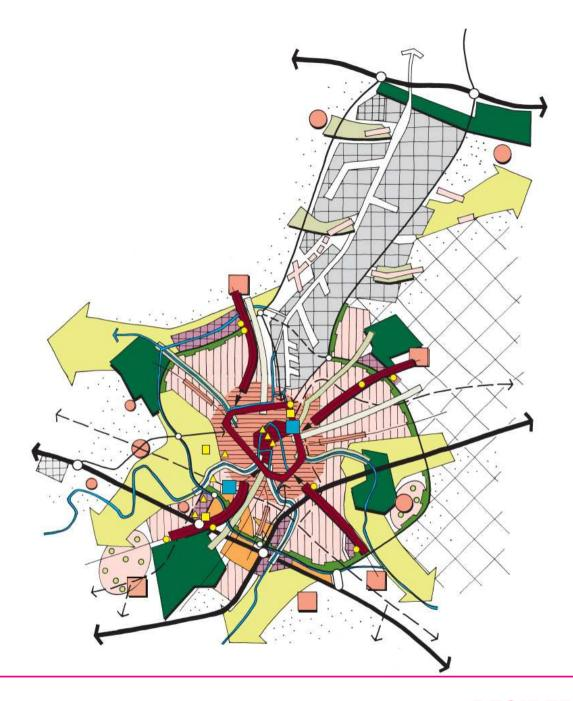








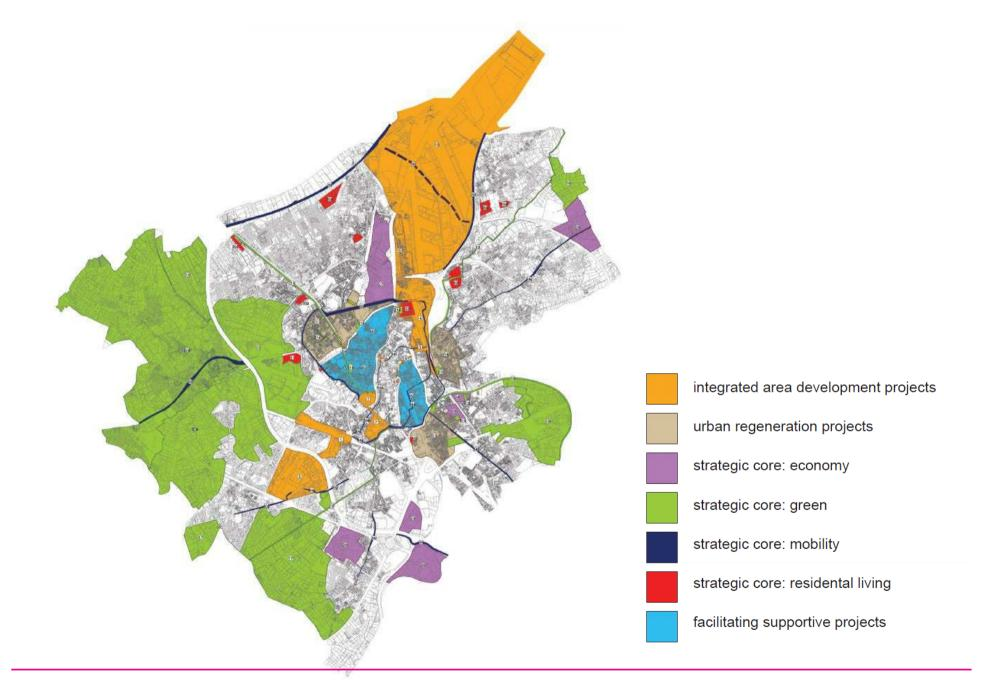
- Ghent is a planning-minded city
- 2003 spatial structure plan
- 2003 2010 methodology to evaluate and measure the implementation of the plan
- a yearly monitoring system



**DESIRED SPATIAL STRUCTURE** 

- a set of criteria for the evaluation of planning efforts
- evaluate a series of quantitative goals

(number of additional dwellings, space for commercial goals, space for natue and woodland, new parks and stand-still concerning nature and green spaces)



## **STRATEGIC CORE PROJECTS**



**STRATEGIC CORE PROJECTS** | The Loop





**STRATEGIC CORE PROJECTS** | Oude dokken



**STRATEGIC CORE PROJECTS** | station Gent Sint-Pieters



**STRATEGIC CORE PROJECTS** | station Gent Sint-Pieters



**STRATEGIC CORE PROJECTS** | groenas



STRATEGIC CORE PROJECTS | Kobra



**STRATEGIC CORE PROJECTS** | Gentbrugse Meersen




**STRATEGIC CORE PROJECTS** | Rabot




**STRATEGIC CORE PROJECTS** | Rabot



**STRATEGIC CORE PROJECTS** | Eiland Zwijnaarde



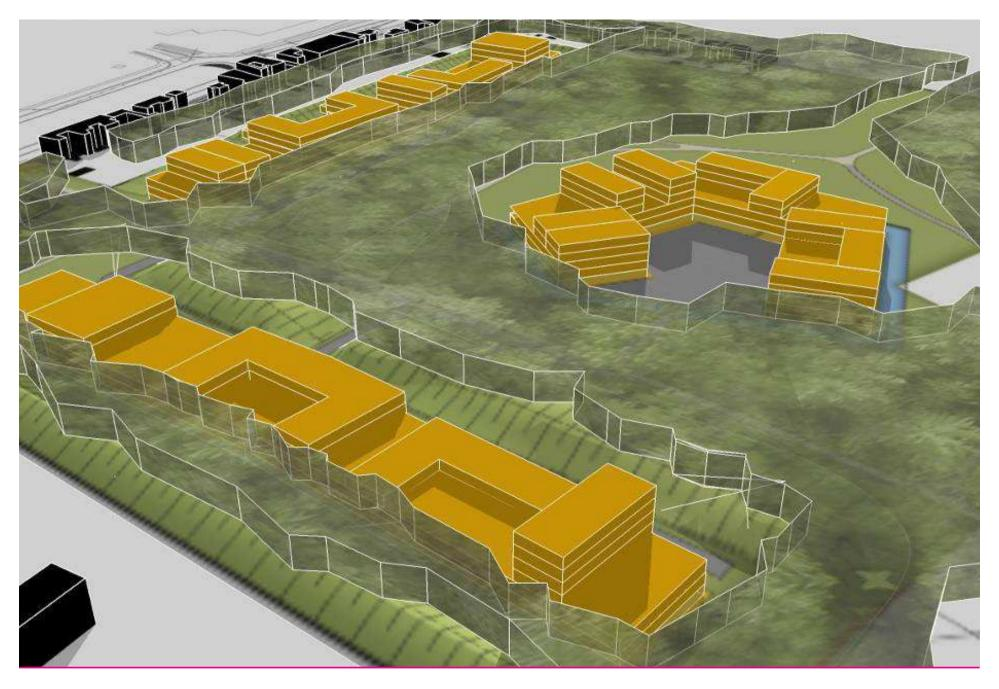
**STRATEGIC CORE PROJECTS** | lichtplan



**STRATEGIC CORE PROJECTS** | lichtplan: Breydel




**STRATEGIC CORE PROJECTS** | Holainhof




**STRATEGIC CORE PROJECTS** | wetenschapspark Rijvissche



**STRATEGIC CORE PROJECTS** | de Waalse Krook



**STRATEGIC CORE PROJECTS** | P&R Gentbrugge



**STRATEGIC CORE PROJECTS** | Ledeberg leeft



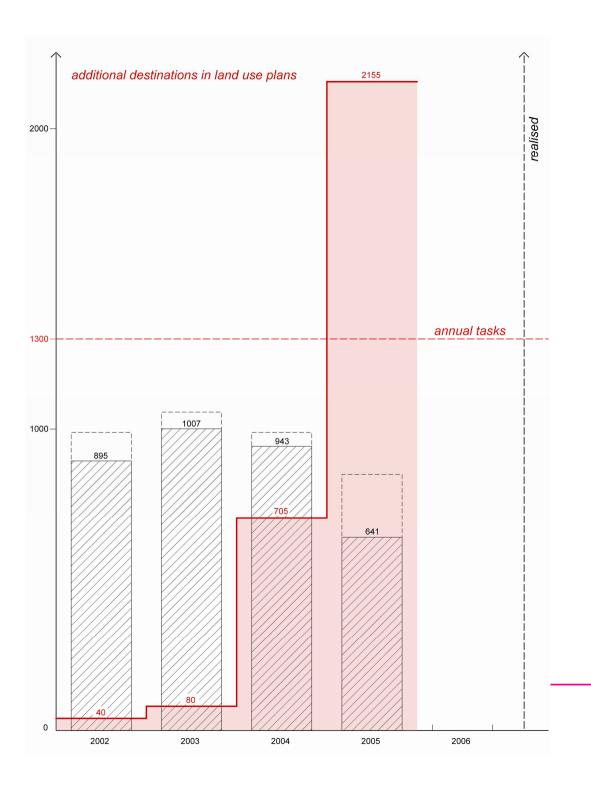
**STRATEGIC CORE PROJECTS** | Arbedpark



- focus on 12 'core projects' that embody the structure plan in a qualitative manner
- after 7 years the structure plan remains valid for most of the core projects
- the implementation is often far more difficult



- quantitative analysis is build around 4 aspects:
  - measurement of a number of indicators (tasks)
  - systematic actualisation of indicators
  - testing of indicators in relation to the tasks
  - focusing on actions and measures to optimally fulfil the tasks
  - •good data collection supports the process

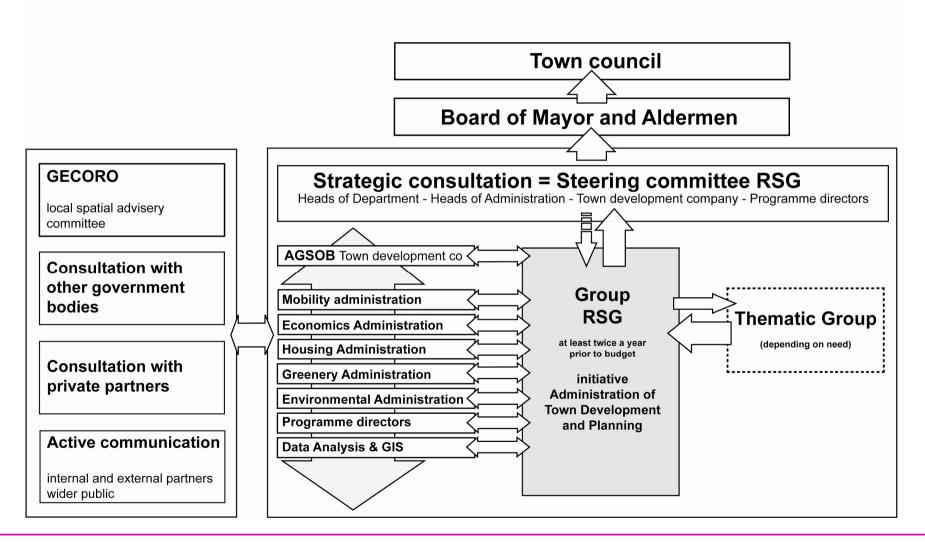


## **MONITORING SYSTEM**

- internal partners
- external partners
- wider public



## Consulting structure for implementation of the strategic spatial structure plan (RSG) | 2008-2012





- addition of new strategic core projects
- refined list of priorities
- tasks: distinction between planning and implementation
- a number of aspects require clarrification
- the managing role of the Administration of Urban and Spatial Planning is crucial



- annual screening is a strong and accurate way of monitoring
- adjusting the continued effects of a spatial policy plan in a transsector manner
- a good consultation structure and management are necessary
- quality control during the realisation of the strategic core project could be improved
- better communication?
- regard to the preparations for the review of the spatial structure plan after 2012