





Attract-SEE: Assessing Territorial Attractiveness in SEE

Towards Monitoring Information System for Territorial Attractiveness

Vienna, 23.5.2014

Blaž Barborič









Content:

- Facts about the project,
- Towards Monitoring Information System for Territorial Attractiveness,
- Possible future network activities







Project's ID

- Project of the 4th Call South East Europe Transnational Cooperation Programme
- Priority Axis 4: Development of transnational synergies for sustainable growth areas
- AoI: Promote a balanced pattern of attractive and acessible growth areas
- Cofinanced by ERDF and IPA Funds
- Total budget: 1,7 MIO EURO
- Project duration: 1.October 2012 30.
 September 2014

Attract SEE cooperation area





Attract SEE project partner countries, regions, entities

SEE transnational cooperation area

other countries









Who are we?

10 project partners



- 1 strategic associated partner
 Association of Municipalities and Towns of Slovenia
- 8 observers

Public Institution for Management of
Protected Natural Values in the Area of the
Koprivnica-Križevci County (Croatia)
Surveying and Mapping Authority of the
Republic of Slovenia
Town of Koprivnica (Croatia)
Statistical office of the Republic of Slovenia
Municipality of Maribor (Slovenia)
Statistical office of Republic of Serbia
State geodetic administration (Croatia)
EUROGI - European Umbrella Organisation
for Geographic Information (Netherlands)

Geodetic Institute of Slovenia (Lead Partner)
Central European Institute of Technology
ALANOVA (Austria)
Office for National Economic Planning (Hungary)
Emilia-Romagna Region (Italy)
Ministry of the Environment and Spatial Planning (Slovenia)
The Regional Environmental Center for Central and Eastern
Europe (Slovenia)
Republic Agency for Spatial Planning (Serbia)
Network of Associations of Local Authorities in South-East
Europe (Former Yugoslav Republic of Macedonia)
Institute for spatial planning of the Koprivnica-Križevci
County (Croatia)
Federal Ministry of Physical Planning (Bosnia and

6 EU countries : Austria, Hungary, Italy, Netherlands (OP), Slovenia (LP) 3 Non EU countries: Bosnia and Herzegovina,

Macedonia, Serbia

Hercegovina)









Why the project was developed?

- A need for evidence based (territorial) policy in the SEE countries,
- A need for better territorial coordination of EU and national public policies,
- Initial partners of the project shared the believe that achievement and implementation of territorial development goals are threatened by lack of territorial knowledge.







Koncept of the project

Interlinkage of two thematic aspects

Creation of a common territorial monitoring system

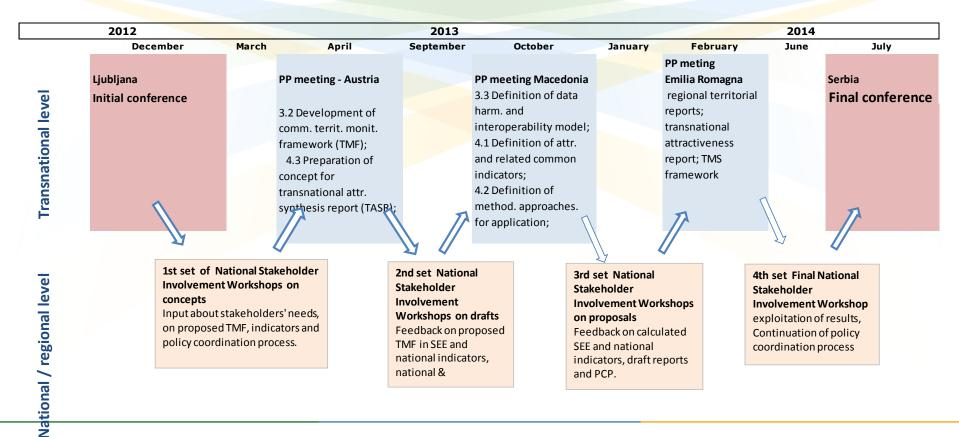
Improvement of a policy coordination process







Interlinkage of territorial monitoring and policy coordination processes









Planned results ...

- to create a common territorial monitoring system suited to the needs of policy and decision makers,
- to develop tools and approaches useful for policy makers to enhance the quality of development decisions,
- territorial quality and attractiveness report transnational and national/ regional level,
- to design a policy coordination process in order to improve communication and cooperation among different policy and decision makers and national and regional stakeholders.













Towards Monitoring Information System for Territorial Attractiveness

- Defining the Attractiveness,
- Selecting common indicators and values of, indicators on regional/national level,
- Built data model for common territorial attractiveness indicators,
- Creating Common Territorrial Monitoring Framework on transnational level and action plans for CTMF at national level,
- Preparation of attractiveness reports (national, transnational level)-



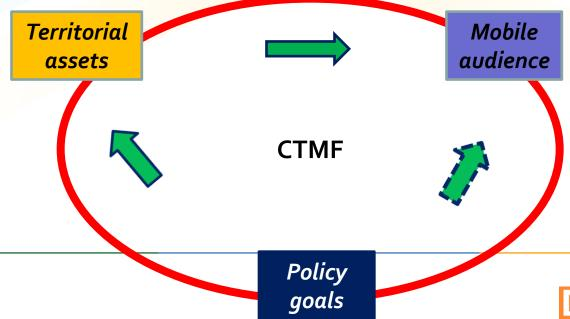






The meaning of "attractiveness": attracting whom, where, how?

Territorial attractiveness is defined as capacity of certain territory's Territorial Capitals and Assets to attract and retain target groups (tourists, residents, migrants and companies/investments) by already existing or developed advantages, imposed by relevant policies and their goals









The Attract-SEE approach to Territorial Attractiveness

"Territorial Attractiveness" relies upon multi-dimensional assets of areas / regions ("places"), as an opportunity to pursue Europe 2020 "smart, sustainable and inclusive growth":

- Smart growth: an economy based on knowledge and innovation;
- Sustainable growth: a resource efficient, greener, more competitive economy;
- Inclusive growth: high-employment economy delivering social/territorial cohesion.







The Attract-SEE approach to Territorial Attractiveness

- Territorial Capital adopted by ESPON ATTREG (Environmental, Anthropic, Socio-cultural, Economic/Human, Institutional Capitals) is "what make territory attractive", driver of attractiveness of territory
- -Territorial Capital made up of a system of assets that supports the growth of quality of life as well as the efficiency and competitiveness of the regional economy,
- "Audience", target group (such as, enterprises, investors, migrants, tourists, residents)

Attractiveness is an the interaction of a complex set of characteristics of assets, with the attraction of various "audiences"

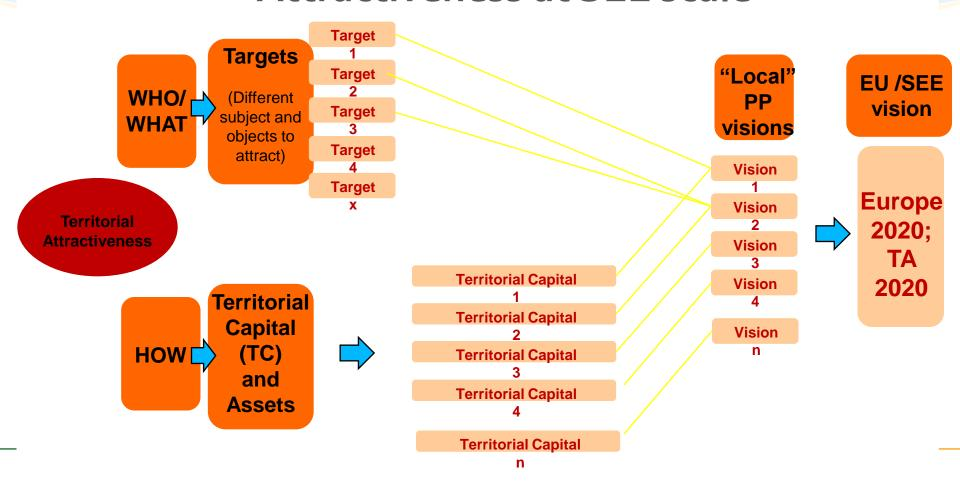








A concept for monitoring Territorial Attractiveness at SEE scale









Attractiveness indicators

For individual assets of the certain capital we used existing databases to find appropriate indicators:

 Eurostat, OECD, European Commission, European Environmental Agency, United Nations, UNECO, World bank, ESPON projects.

	N° OF SUGGESTED (FOR	N° OF
	ALL PP)	OPTIONAL
ENVIROMENTAL	7	
CAPITAL		
ANTHROPIC CAPITAL	1 (+1)	1
SOCIO-CULTURAL	5	
CAPITAL		
ECONOMIC/HUMAN	14	
CAPITAL		
INSTITUTIONAL	1 (+1)	
CAPITAL		
SUM	29 (+2)	1 DEA







Attractiveness indicators data analysis – by PP

Project partner	Value-data collected for common territorial attractiveness indicators (29+2)
Slovenia	28
Austria	31
Italy	30
Hungary	29
Serbia	28
Croatia	29



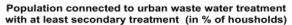


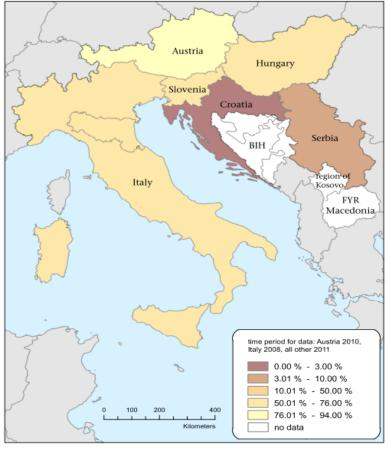


Mapping of SEE common attractiveness

indicators

- The 28 map presentations of data collection for the indicators were made,
- preparation of priority indicators has been made where most recent data of indicators were selected for mapping presentation,





The region of Kosovo is mapped separately because of the lack of data. This designation is without prejudice to positions on status, and is in line with the UNSC resolution 1244/99.



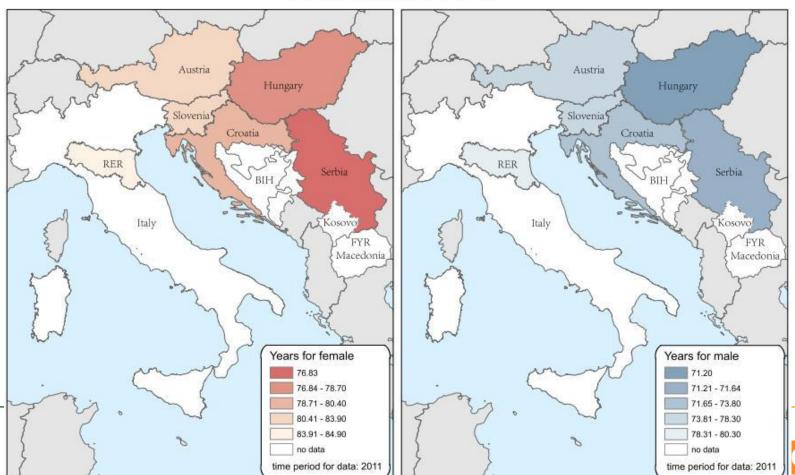






Mapping of SEE common attractiveness indicators

Life expectancy at birth by sex









Attractiveness and Territorial quality and attractiveness reports

General structure of the national/regional report:

Chapter 1

Context analysis: territorial capital and assets in your territory

Chapter 2

Attractiveness strategy: general objectives and list of policy priorities

Chapter 3

Analysis of the policy priorities for Territorial Attractiveness

Chapter 4

Integration of the different priority policies

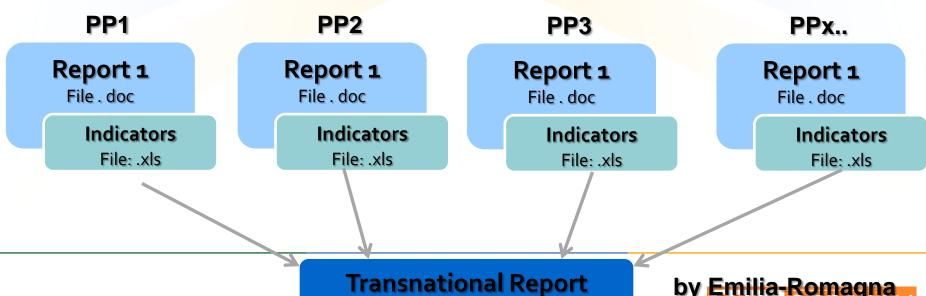






Attractiveness and Territorial quality and attractiveness reports

The Project partner reportd are the basis for the setting up of the transnational report



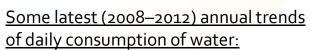
by Emilia-Romagna



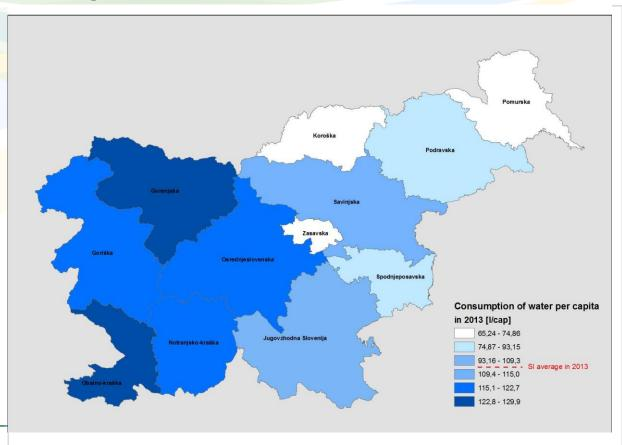




Example of Slovenian national report, Territorial Capitals and Assets



- •–1.49%/year ... Republic of Slovenia (average)
- •–6.12%/year ... Koroška Statistical Region (the lowest trend)
- •+4.90%/year ... Notranjska Statistical Region (the highest trend)
- •–4.56%/year ... Central Slovenian
 Statistical Region









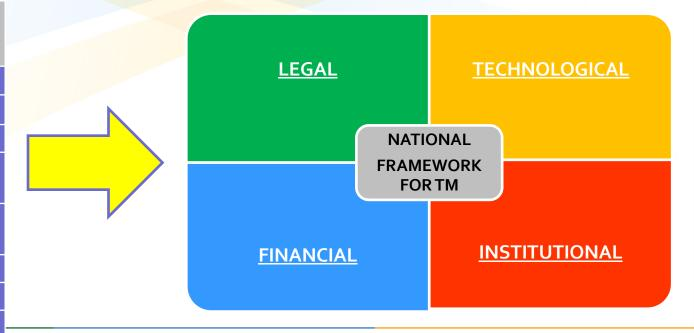


Main result of the project

 Creating Common Territorrial Monitoring Framework on transnational level and action plans for CTMF at national level

Input (goals) Legal framework Content Institutional framework Technological framework Reporting Users MECHANISM FOR THE ADOPTION OF

MEASURES



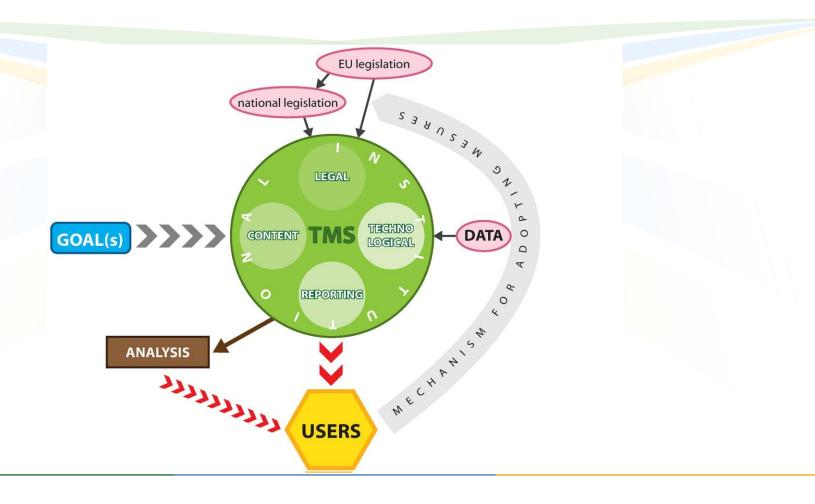








Concept of territorial monitoring framework









Attract – SEE: possible future network activities

- Implementation of Monitoring Information System for Territorial Attractiveness Based on CTMF, data model, common metadata standards,
- Analysis of the availability of building plots for different types of potential investors including information on availability of public infrastructure,
- Capture data on the extent and characteristics of brownfield sites
 (including underutilized urban areas) and analysis of degraded areas
 (industrial, transport and especially urban brownfield residential areas).
- Establishment of Spatial Observatories at national level. ESPON collects and processed spatial data only to the NUTS 3 level.







Thank you for your attention!

More information on:

www.attract-see.eu

blaz.barboric@gis.si

