

# Mobility Patterns and Lifestyles in Vienna – Case Study Liesing

Local mobility behavior – views from Vienna

CORP | 22 June 2016 Jiannis Kaucic Austrian Institute for Regional Studies and Spatial Planning

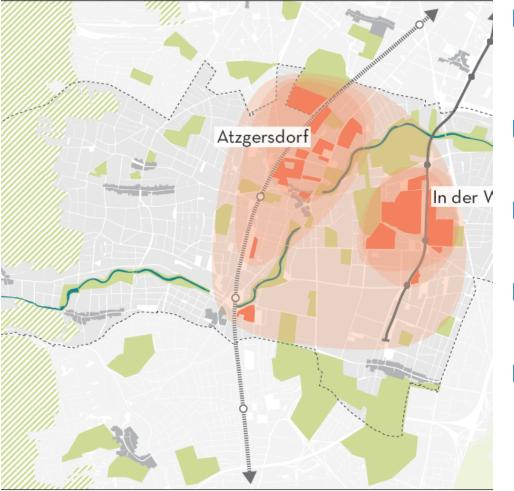


#### Analysis of mobility patterns and lifestyles in Vienna

- Background:
  - Urban development area Liesing in the south of Vienna
  - Road network and Transport infrastructure at capacity limits
  - Challenge: car traffic, housing development and green spaces
- Objectives of our research:
  - Analysis of the relationship between Housing, Lifestyles and Mobility
  - Focus on leisure activities
  - Testing methods to convince residents of sustainable mobility behaviour



#### **Characteristics of the district Liesing**



- ULL Liesing as one of Vienna's areas of main future housing development
- Liesing 95.000 inhabitants (2012);
  in ULL up to +35.000 by 2025
- Offers huge reserves for settlement activity
- District with low settlement density and many green spaces
- Proximity to green belt of Vienna ("Wienerwald")

Source: Perspektive Liesing, 2014



#### **Characteristics of the district Liesing**



Source: Perspektive Liesing, 2014

- High-level public transport (railway and metro) in two South-North directed corridors
- High traffic loads in road network, commuter traffic from the southern hinterland
- Connection of local centers within the district unsatisfactory
- Network of cycle paths and footpaths is fragmentary and of low quality
- Highest motorization & modal split car in Vienna



#### Methodological Approach

#### Survey

- 424 semi-structured telephone interviews
- <u>"Communal Probes"</u>
  - Creative public participation to reflect individual mobility behaviour

#### Exhibition

- Presenting Casual and its results
- Wall of ideas, inspiration catalogue
- Discussions with stakeholders

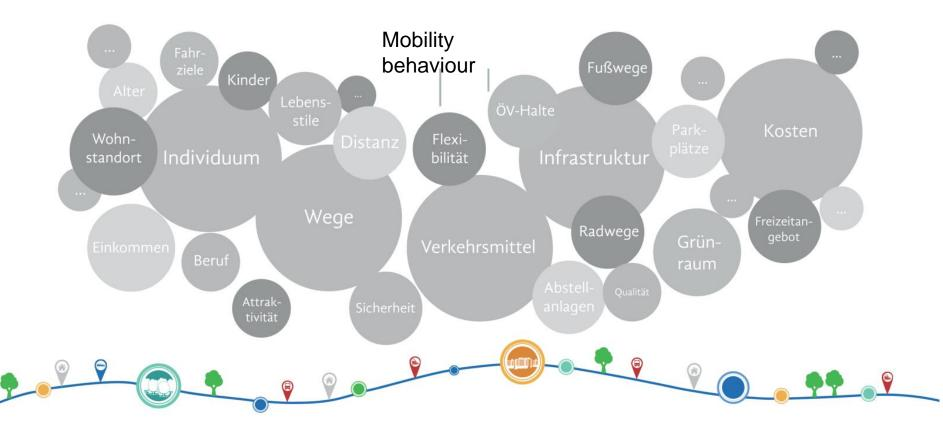








#### Mobility behaviour and parameters influencing it



Source: CASUAL, 2016



#### Defining mobility patterns and lifestyle

#### Mobility patterns:

 habitual behavior of individuals in order to satisfy their mobility demand (choice of transport mode and travel distance)

#### Lifestyle:

- Goals in life, importance of certain areas, values (Hammer, Steiner 2006)
- Individuals express their social position through specific patterns of behavior, consumption and leisure (Weber (1972), Bourdieu (1984))
- These behavioral patterns are shaped by underlying opinions and orientations, including beliefs, interests and attitudes



#### The data

- Representative stated preferences survey (n > 400):
  - Housing situation, housing form, green space availability
  - Orientations and opinions with regard to leisure and travel infrastructure
  - Resident's leisure behavior
  - Mobility patterns (primarily mode choice) for leisure activities

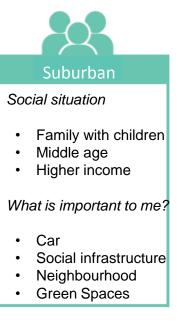
#### Communal probes:

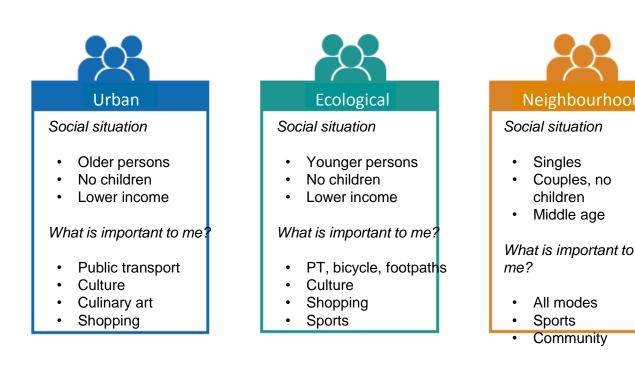
- Support the interpretation of the quantitative hard facts by providing a phenomenological perspective
- Inquiry of subjective needs towards infrastructure, important places in the neighborhood, qualitative aspects of trips and trip alternatives
- Desired mobility versus practicability, assessment of means of transport, mobility barriers, daily mobility chains



#### The construct of lifestyle

Built from the elements mobility orientations, leisure orientations and leisure behavior, representing customary leisure activities (rating scales)





Neighbourhood

Singles

children Middle age

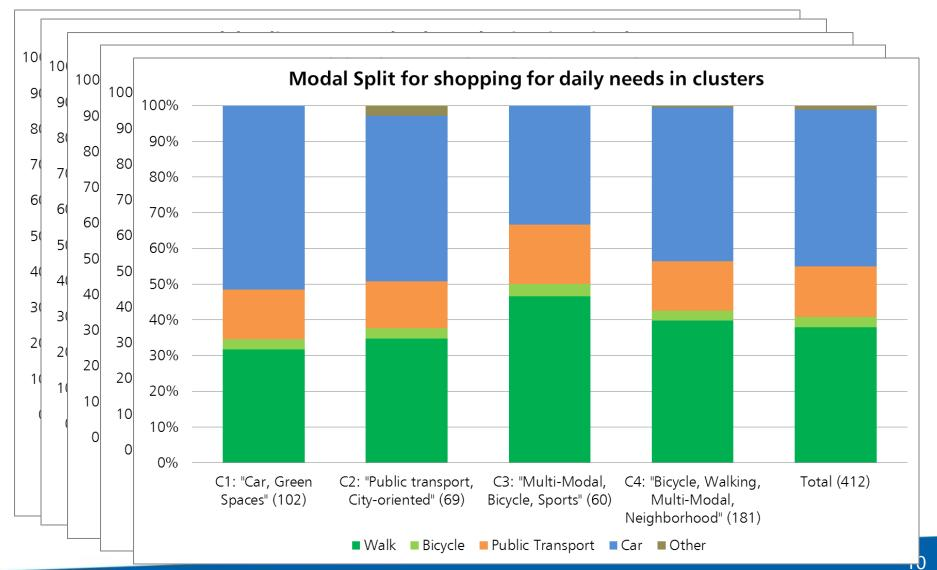
All modes

Sports Community

Couples, no



#### Lifestyle types and mode choice





#### Dichotomy between desired and actual mobility

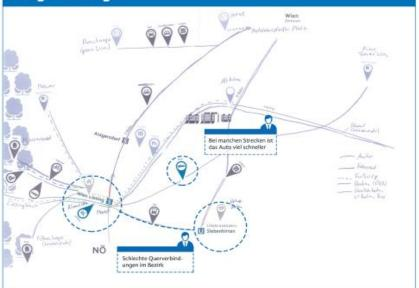
#### Mobility data Liesing

- Modal split of individual motorized traffic and motorization are high
- Car-centred mobility in daily trips (45% to work and for daily shopping)

#### Mobility orientations survey and identified lifestyle types

- The connection to public transport is most important
- Judgement of individual motorized mobility is significantly below
- Negative image due to traffic and high transit mobility
- Multi-modality of mobility orientations

#### **Tägliche Wege**





#### Actual versus desired mobility

- Criticism on connections from east to west
- Accessibility advantage of car
- PT desired for tangential connections
- Missing alternatives for mobility

#### This analysis shows planners

- Infrastructural constraints
- De-facto mobility and room for change



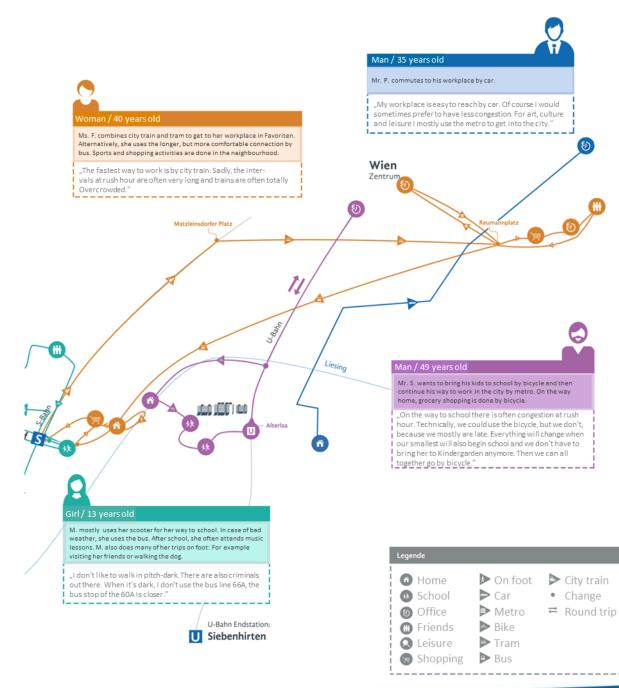
#### Complex relationships between lifestyle, social factors, location and mobility

- Analysis of the identified clusters showed
  - Relationships between personal and household characteristics, housing location, availability of green areas, availability of transport modes and the chosen lifestyle
  - The decision on the place of residence and the possibility and desire to own certain private goods is influenced by socio-economic factors and the stage of life
  - The location within the city on the other hand determines the availability and accessibility of public infrastructure
  - This influences freedom of choice of transport mode



#### Modal choice for daily and leisure trips

- A mixture of lifestyle, social factors and location factors impacts mode choice
- Trip purpose (daily trip or leisure trip), related destination and accessibility constraints form the decision
- Survey results:
  - Picture of multi-modality regarding mobility orientations
  - For trips to work and training as well as for shopping for daily needs opposing reality
  - Factors location, accessibility and travel time emerge
  - Modal split for leisure trips better represents the multi-modal mobility orientations: The share of trips done by car is lower
  - In this case lifestyle overlays and stratifies the influence of locational factors



### Mobility chains and multimodality

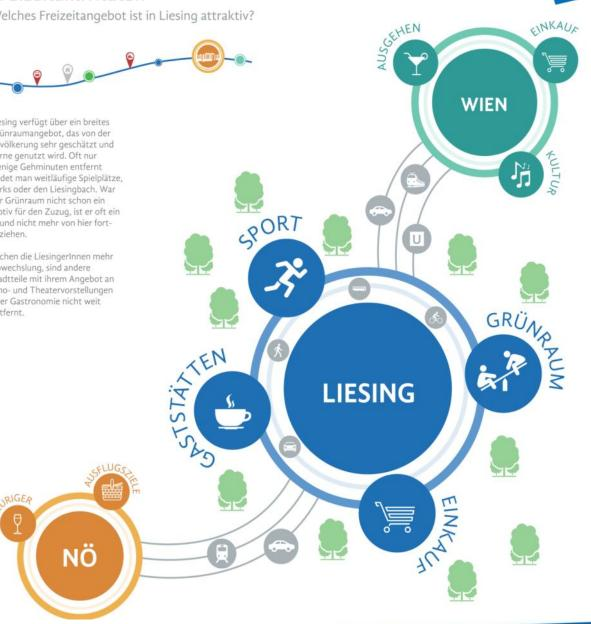
#### Freizeitaktivitäten

Welches Freizeitangebot ist in Liesing attraktiv?



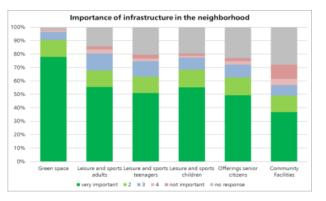
Liesing verfügt über ein breites Grünraumangebot, das von der Bevölkerung sehr geschätzt und gerne genutzt wird. Oft nur wenige Gehminuten entfernt findet man weitläufige Spielplätze, Parks oder den Liesingbach. War der Grünraum nicht schon ein Motiv für den Zuzug, ist er oft ein Grund nicht mehr von hier fortzuziehen.

Suchen die LiesingerInnen mehr Abwechslung, sind andere Stadtteile mit ihrem Angebot an Kino- und Theatervorstellungen oder Gastronomie nicht weit entfernt.



#### Leisure orientation Liesing

- Attractiveness of green space versus other infrastructure
- Leisure activities in the district
- Arts, culture, gastronomy in city centre





## Thank you for your attention!

Jiannis Kaucic kaucic@oir.at Austrian Institute for Spatial Planning